# www.cheminsdesparcs.fr

Tours et détours dans les Parcs naturels régionaux de Provence-Alpes-Côte d'Azur PNR Alpilles In partnership with OT Maussane-les-Alpilles

Les Baux-de-Prov

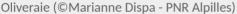
Maussar

## MAUSSANE LES ALPILLES - Towards Les-Baux-de-Provence



Maussane-les-Alpilles





## Among olive trees and scrubland, a loop with exceptional landscapes, around a rich built and amazing heritage!

Discover the olive crops classified as AOC, the many irrigation canals, stone built houses, a cave house ... the route passes under the rocky outcrop of Baux which looks like a boat prow close up and from far, it remains a stunning view. The scrubland reveals a quite unusual scenery of Provence, with its "baou trouca" pierced rocks. The trail ends by crossing the old Maussane and passing through the village center.

#### **Useful information**

Paradou

Practice : WALKING

Duration : 3 h 30

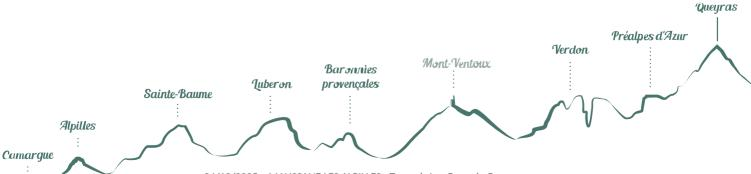
Length : 11.1 km

Trek ascent : 170 m

Difficulty : Medium

Type : Boucle

Themes : A lookout, a viewpoint, Heritage and history



# Trek

Departure : House of Tourism, Maussane-les-Alpilles Arrival : House of Tourism, Maussane-les-Alpilles Markings : — PR

Back to the Tourist Office, cross the parking lot and turn left on the CD5.

**1** - Take the first left, pass the municipal pool and after the small town square, go left. At the give-way, turn right. At the exit of Maussane (road sign), pass under the aqueduct and turn right on the road between the golf course and the foothill. Follow this paved road, cross the golf course to the cattle guard.

**2** - Head to the left track. In front of the boulders, leave behnd the 2nd cattle guard on the left and turn right. 50m further, go left at the start of the 18th hole. While the track goes off to the left, reach the D27 by the small road along the stone wall. Opposite Baumanière, take a right onto the D27 for 50m.

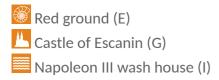
**3** - Go left towards the retirement home. Continue on the road for 150m and turn left into the alley between the houses. At the next intersection, turn right, go up the trail until reaching and going along a stone wall. At the curve, go straight, go slightly up the forest track to the left. Go down and reach the D78F road.

**4** - Cross the D78F then go down the opposite path. Walk along the canal to the left towards Le Paradou. At the junction of 5 roads, continue straight on the road with the oratory under Aleppo pine.

**5** - Come out on the D78d, then turn right for 50m. At the oratory, turn left into the Chemin de Bourgeac. After 600m, turn left to the Méjan domain. After the olive groves, turn right onto the path that dominates the village. Facing the black metal gate, go down to the right towards the village. At the stop sign, cross the Avenue Cornille and enter the village on the opposite side. Turn left at the end of the street, then walk past the town hall, the church and the Place du Marché. After the Avenue Baptiste Blanc, go left onto the D5 to reach the car park from the start.

# On your path...





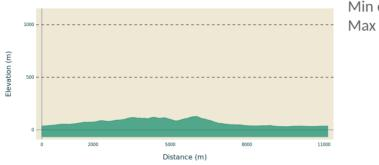
L Old railway line (F) Mural by Jean-Claude Quilici (H)

# All useful information

### **Advices**

For safety issues and for the preservation of forests, access to natural areas is regulated from June to September. Get information during the summer at 08 11 20 13 13 (cost of a local call), on www.bouches-du-rhone.pref.gouv.fr, or the free application MYPROVENCE ENVIE DE BALADE (available on App Store and Android Market).

#### **Altimetric profile**



Min elevation 31 m Max elevation 128 m

#### Transports

Public transport timetables are available at www.lepilote.com

#### Access

At 10km south-southwest of St-Remy-de-Provence through the D5. Follow the "Maison du Tourisme" indications.

#### **Advised parking**

Car park of the House of Tourism, Maussane-les-Alpilles

#### Source

Bouches-du-Rhône Tourisme

## *i* Information desks

House of the Alpilles Regional Nature Park



2, boulevard Marceau, 13210 Saint-Rémy-de-Provence contact@parc-alpilles.fr Tel : +33 (0)4 90 90 44 00 http://www.parc-alpilles.fr/

OT Maussane-les-Alpilles Avenue des Alpilles, 13520 Maussane-les-Alpilles

tourisme@maussane.com Tel : +33 (0)4 90 54 23 13 http://www.maussane.com/



#### Castle of Baux-de-Provence (A)

Between vineyards and olive trees, stands the castle of Baux-de-Provence. The oldest remains of the medieval castle of Les Baux date back to the 12th century. On the same date, the village around the castle already existed, with its few streets, its houses partly troglodytes (dug in the rock) and its two churches: Saint-Vincent in the middle of the houses on the spur and Saint-André with its cemetery at the foot of the slope.

Attribution : ©Rémi Sérange - PNR Alpilles



#### 🛃 AOP Les Baux-de-Provence (B)

The Protected Designation of Origin "Les Baux-de-Provence" was obtained for the wines, in 1995. It now includes 12 producers who cultivate 350 hectares of vineyards on the northern and southern slopes of the Alpilles, for an annual production of 9,000 hectolitres. This production is obtained 85% in organic farming. The producers are also willing to include this specificity as a mandatory criterion, so as to become the first organic PDO wine in France.

Attribution : ©Office de tourisme des Baux-de-Provence



#### PDO Valley des Baux-de-Provence (C)

In respect of olives and olive oils, the protected designation of origin "Valley of Baux-de-Provence" is today the symbol of quality. It was obtained on August 31, 1997 for three products: broken green olives, pitted black olives and olive oil. The olive trees bathed in the Provencal sun produce "Ardente" olive oils with fruity aromas. To note : olive oil from the Baux-de-Provence Valley currently accounts for 30% of national production!

Attribution : ©Office de tourisme des Baux-de-Provence



#### The holed rocks (D)

The *baou troucas* or holed rocks can be observed from the track. Looking up, you will notice an irregular calcareous rock, with numerous holes.

Attribution : ©Marianne Dispa - PNR Alpilles



## 🞯 Red ground (E)

Bauxite, named after the Baux-de-Provence, is a mix of clay, aluminum oxide and iron oxide, generally red but sometimes tiger or whitish color, depending on the iron oxide and impurity content.

Attribution : ©Marianne Dispa - PNR Alpilles



### Cld railway line (F)

Started in 1868, the construction of the Arles-Salon railway line was completed in 1887. In 1900, a traffic evaluation shows that the number of passengers and goods (cereals, wine, coal) is small. Although the prosperity of the villages benefited from connection to the rail network, the line was finally closed in 1950, in a context favorable to road traffic.

Attribution : ©Rémi Sérange - PNR Alpilles



### 🔼 Castle of Escanin (G)

The estate of the Escanin Castle is surrounded by ancient plane trees. A chapel of the 18th century is hidden inside.

Attribution : ©Marianne Dispa - PNR Alpilles



#### 🔼 Mural by Jean-Claude Quilici (H)

This mural was realized in 2014 by 35 students under the mentorship of the artist Jean-Claude Quilici. The latter is a painter of Corsican origin, born in Marseille in 1941, who has a workshop in Maussane-les-Alpilles. Specialized in Provencal painting, he exhibited in the largest French, American and Japanese galleries. ;Among other things, he has created a 40m by 4m mural for the University of Corte and a 130m long mural for the Marseille metro.

Attribution : ©Rémi Sérange - PNR Alpilles



## Napoleon III wash house (I)

This Second Empire wash house style (Napoleon III), was inaugurated on March 26, 1865, after having been realized by the Avignon architect Louis Astruc. The inhabitants of the town came there to do their laundry, making an important social meeting place. For the period this wash house presented a great particularity : It allowed to do the laundry standing, and no longer on the knees. ;

Attribution : ©Rémi Sérange - PNR Alpilles

# www.cheminsdesparcs.fr

Tours et détours dans les Parcs naturels régionaux de Provence-Alpes-Côte d'Azur



- En aucun cas les auteurs des contenus de ce site ne sauraient être tenus pour responsables de problèmes ou d'accidents sur les itinéraires cités.
- Cependant, nous comptons sur vous pour signaler toutes contradictions importantes entre cette fiche et le terrain.
- Pensez également à signaler les éventuels problèmes rencontrés pendant votre balade sur http:// sentinelles.sportsdenature.fr (erreur de balisage, panneau défectueux, pollution, conflit d'usages...).
- La vente de cette fiche est autorisée au coût d'impression.
- Ne pas jeter dans la nature.

L'outil Geotrek a été financé par l'Union européenne, le Parc national des Ecrins et le Parc national du Mercantour.

Le projet Chemins des Parcs est financé par la Région Provence-Alpes-Côte-d'Azur et les Parcs naturels régionaux des Alpilles, de Camargue, du Luberon, du Queyras et du Verdon.

Ce projet partenarial rassemble également le Comité Régional du Tourisme, les agences départementales de développement touristique, les offices de tourisme et les syndicats d'initiative.

- The authors of this website will in no case be held responsible for problems or accidents on the routes mentioned.
- We count on you to point out any inconsistency between this content and the field itineraries
- Please report any problems encountered on the routes (route marking problems, defective panels, pollution, conflict of uses ...) on http://sentinelles.sportsdenature.fr
- The sale of this sheet is authorized at the cost of printing
- Please don't litter

The Geotrek tool was funded by the European Union, the Ecrins National Park and the Mercantour National Park.

The Chemins des Parcs project is funded by the Provence-Alpes-Côte-d'Azur Region and the regional nature parks of Alpilles, Camargue, Luberon, Queyras and the Verdon.

This project was developed in partnership with the Regional Tourism Committee, the departmental tourist development agencies, and tourist offices.

# www.cheminsdesparcs.fr

*Tours et détours dans les Parcs naturels régionaux de Provence-Alpes-Côte d'Azur* 

Avec le soutien de

Avec l'aide technique de :

• Bouches-du-Rhône Tourisme



GRTgaz