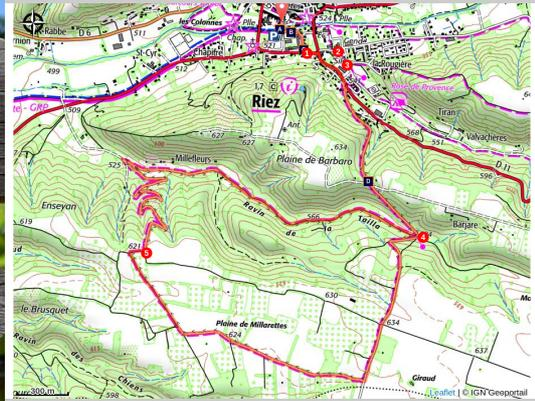


The Millarettes plateau

Riez



Suivre le bon chemin (©Stefano Blanc - PNR Verdon)

Choose a family walk in the lavender fields and in the middle of the olive tree fields, two crops that testify of the glorious past of the agricultural city of Riez.

Riez La Romaine is a character city full of architectural heritage (columns, baptistry, Roman ruins, fountains...), but the town is also at the heart of an agricultural area and a rural environment to be discovered. During this walk, you will reach to the plateau and encounter lavender fields, olive groves, and the famous Silo de Riez (monument).

Useful information

Practice : WALKING

Duration : 3 h

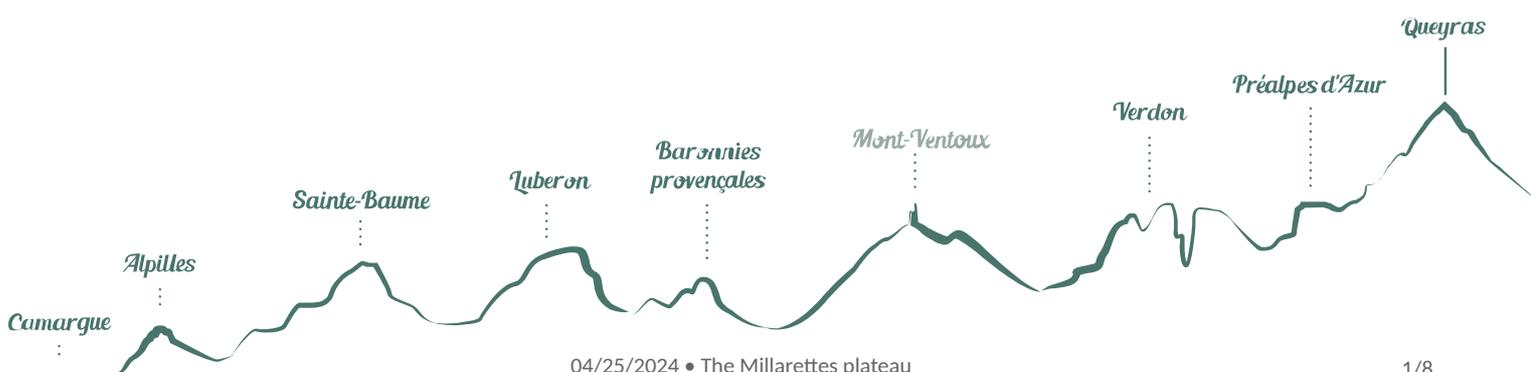
Length : 9.9 km

Trek ascent : 242 m

Difficulty : Easy

Type : Boucle

Themes : A lookout, a viewpoint, Flora, Heritage and history



Trek

Departure : From the car park of the Pré de Foire

Arrival : From the car park of the Pré de Foire

Markings :  PR

From the hiking panels, at the car park of Pré-de-Foire, reach the Silo de Riez. Take the small road along the Colostre and go around the high school.

1 - At the H. Bourret Boulevard, turn left and reach the Sainte-Croix road. Cross it.

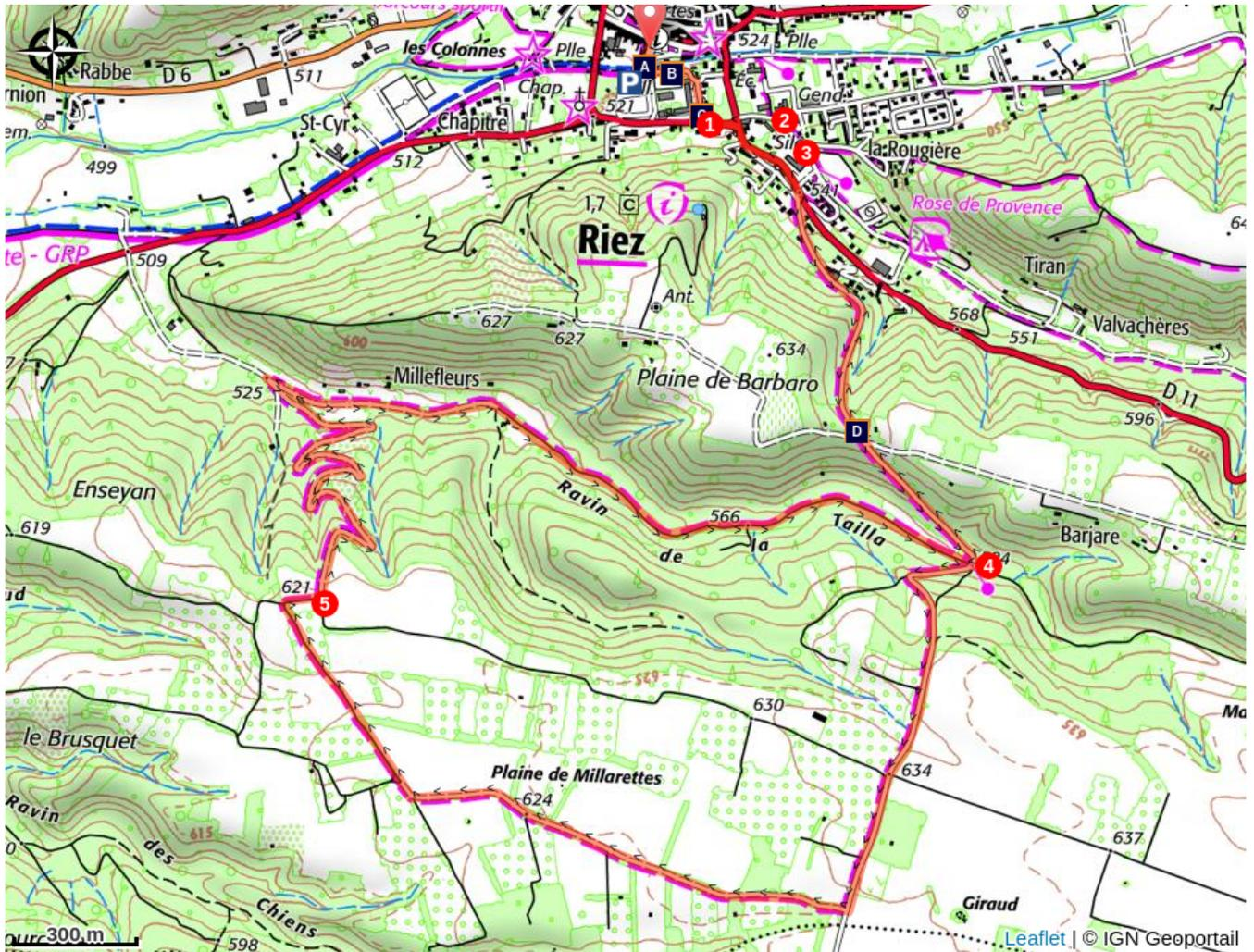
2 - At the police station, go to the right towards the Silo.

3 - On the Revesca path, turn right and head to Millarettes, then right again at the next intersection. Cross the departmental road D11 and go up the paved road across for 1.2km / less than a mile.

4 - Go up the road until the Millarettes plateau. At the ledge, take the second road on the right. Continue on the dirt road in the middle of the lavender plantations and the downy oaks for 1.6km / less than a mile.

5 - At the crossing of 3 paths, take the right trail in switchbacks, go down the valley of the Tailla through the oak trees. At the bottom of the valley, turn right. Go up the gravel path gradually until the road (point **4** -). Come back to Riez via the same route used to go.

On your path...



-  Let's give life back to the Colostre! (A)
-  The Roman columns (C)

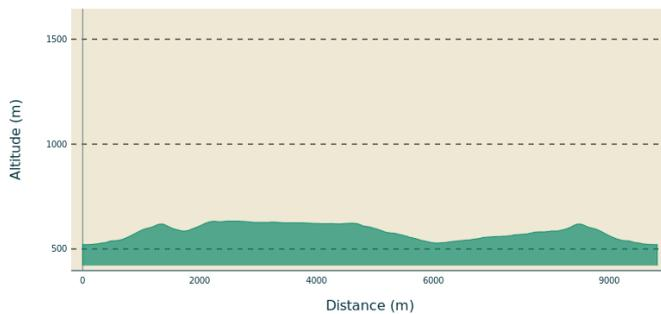
-  The Blanchon fountain (B)
-  View of Roumoules (D)

All useful information

⚠️ **AdVICES**

We recommend 2L of water per person, a hat and proper hiking shoes. Avoid high summer temperatures, leave early. Preferred seasons: June and early July when the lavender blooms

Altimetric profile



Min elevation 521 m
Max elevation 633 m

Transports

Limitons les déplacements en voiture, pensons aux transports en commun ! - **Prenez la ligne régionale BV1 entre Castellane et Riez** du 9 avril au 16 octobre. Depuis Castellane, départ à 7h15, retour 16h15 et 19h10. - **Prenez la ligne TransAgglo - DLVA 132 entre Gréoux les Bains et Riez** du lundi au samedi, depuis Gréoux les Bains départ à 8h27, 8h47, retour à 17h50.

Access

From Gréoux les Bains on the D952

Advised parking

Car park of "Pré de Foire"

Information desks

House of the Verdon Regional Nature Park



Domaine de Valx, 04360 Moustiers-Sainte-Marie

info@parcduverdon.fr

Tel : +33 (0)4 92 74 68 00

<http://www.parcduverdon.fr/>

OT Riez

Allées Louis Gardiol, 04500 Riez

tourisme.riez@wanadoo.fr

Tel : +33 (0)4 92 77 99 09

<http://www.ville-riez.fr/>

On your path...



Let's give life back to the Colostre! (A)

The Colostre is a biological reservoir of great importance for lower Verdon and Durance. But it lost its beauty during the twentieth century, from a bed in braids to a more straight and steep path. If the number of fish species has decreased, the river and its valley still shelter some emblematic species such as the Beaver or the Small Horseshoe bat. A restoration project is under way to restore its good functioning and all its vitality.

Attribution : Corinne Gauthier - PNR Verdon



The Blanchon fountain (B)

The Blanchon fountain (under the Colostre bridge) may date from half of the 18th century. We know that it was repaired in 1826. It is fed by a spring whose water arrives so far through a small underground canal that crosses the cellars of some houses. This system, sometimes poorly maintained in the past by the owners of the houses in question, sometimes diverted for their benefit, could lead to a bad flow at the fountain.

Attribution : Stefano Blanc - PNR Verdon



The Roman columns (C)

The colonnade is located near the Colostre river: four monolithic Roman columns of grey granite, topped with Corinthian capitals in white marble, still support a richly carved architrave in limestone. They are the last vestiges of the portico of a temple dedicated to Apollo, raised in the late 1st century AD. Their distinctive feature is to have been kept in place since ancient times. The building was listed as a historical monument in 1840.

Attribution : Stefano Blanc - PNR Verdon



View of Roumoules (D)

On the Route de Montagnac, you'll have a breathtaking view of the town of Roumoules perched on its hillock.

Attribution : Stefano Blanc - PNR Verdon



- En aucun cas les auteurs des contenus de ce site ne sauraient être tenus pour responsables de problèmes ou d'accidents sur les itinéraires cités.
- Cependant, nous comptons sur vous pour signaler toutes contradictions importantes entre cette fiche et le terrain.
- Pensez également à signaler les éventuels problèmes rencontrés pendant votre balade sur <http://sentinelles.sportsdenature.fr> (erreur de balisage, panneau défectueux, pollution, conflit d'usages...).
- La vente de cette fiche est autorisée au coût d'impression.
- Ne pas jeter dans la nature.

L'outil Geotrek a été financé par l'Union européenne, le Parc national des Ecrins et le Parc national du Mercantour.

Le projet Chemins des Parcs est financé par la Région Provence-Alpes-Côte-d'Azur et les Parcs naturels régionaux des Alpilles, de Camargue, du Luberon, du Queyras et du Verdon.

Ce projet partenarial rassemble également le Comité Régional du Tourisme, les agences départementales de développement touristique, les offices de tourisme et les syndicats d'initiative.

- The authors of this website will in no case be held responsible for problems or accidents on the routes mentioned.
- We count on you to point out any inconsistency between this content and the field itineraries
- Please report any problems encountered on the routes (route marking problems, defective panels, pollution, conflict of uses ...) on <http://sentinelles.sportsdenature.fr>
- The sale of this sheet is authorized at the cost of printing
- Please don't litter

The Geotrek tool was funded by the European Union, the Ecrins National Park and the Mercantour National Park.

The Chemins des Parcs project is funded by the Provence-Alpes-Côte-d'Azur Region and the regional nature parks of Alpilles, Camargue, Luberon, Queyras and the Verdon.

This project was developed in partnership with the Regional Tourism Committee, the departmental tourist development agencies, and tourist offices.

www.cheminsdesparcs.fr

*Tours et détours dans les Parcs naturels régionaux
de Provence-Alpes-Côte d'Azur*

Avec le soutien de

