## www.cheminsdesparcs.fr

Tours et détours dans les Parcs naturels régionaux de Provence-Alpes-Côte d'Azur

# **Col Lacroix**

Abriès-Ristolas





Ristolas (Benjamin Musella - PNR Queyras)

## This hike, by the lower mountain pass for Italy, walks you through a forest with trees of over 500 years and views on the top of the Guil and Val Pellice.

An important crossing and privileged exchanges with the Val Pellice. Discover the ruins of the refuge of Napoleon III, indicative of the importance of existing cross-border relations through this pass. You will go through an old forest where you will see remarkable trees of over 500 years.

#### **Useful information**

Practice : WALKING

Duration : 4 h

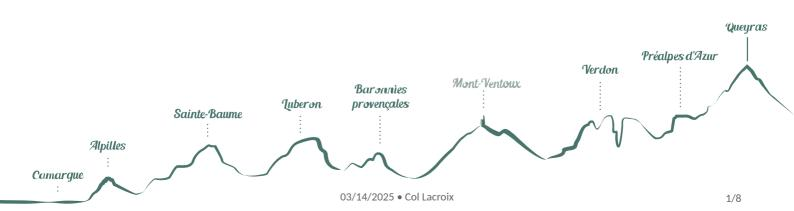
Length: 8.8 km

Trek ascent : 648 m

Difficulty : Medium

Type : Boucle

Themes : Heritage and history



# Trek

Departure : La Monta Arrival : La monta Markings : 🖵 GR®

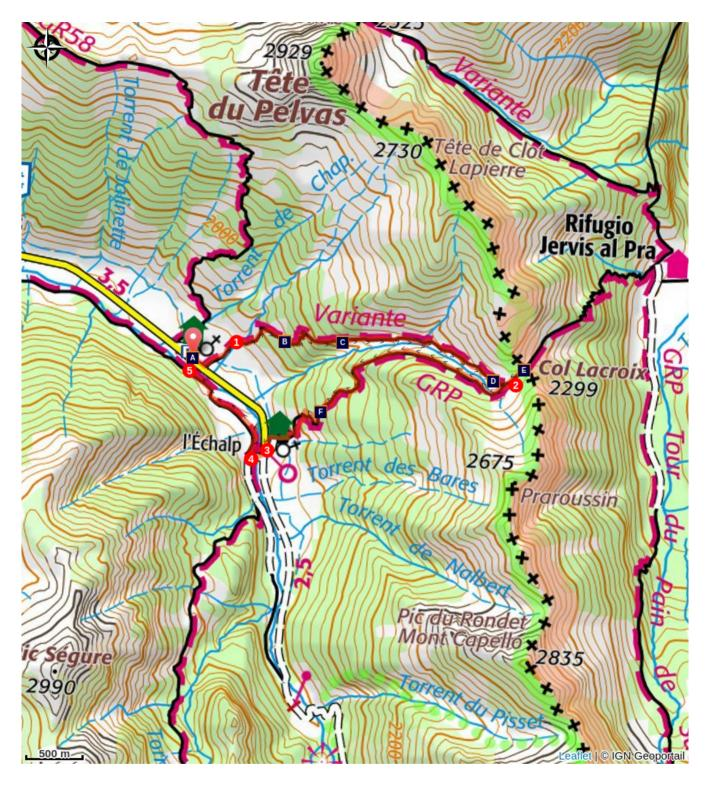
From the car park, go up the road for about 100m and turn left onto a track. Climb for 400m and take the path on the right.

1 - Cross a river, enter the forest and get on the winding path. The path continues on the right and overlooks the stream of Combe Morelle. Follow on level a trail a bit airy. Continue in the valley and in turns, leave behind a sheep pen and the Napoleon refuge on the left. Continue until Col Lacroix Start the descent on the same path used to ascend.

2 - After 50m, take the left path. Cross the stream and follow the valley. Enter the larch forest and after a short delicate passage, follow the same path on the left. Continue downhill through the forest to reach Echalp.

3 - Descend the road and reach the car park from the starting point.

# On your path...

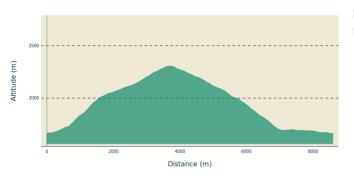


La Monta hamlet (A)
The Upper Guil (C)
Col Lacroix (E)

Eurasian blue tit (B) Napoleon refuge (D) The Larch (F)

# All useful information

#### **Altimetric profile**



Min elevation 1664 m Max elevation 2304 m

#### Transports

05 Voyageur: 04 92 502 505 Tourist Office of Queyras: 04 92 46 76 18

### Access

Follow the D947 to La Monta.

#### Advised parking

La Monta

## *i* Information desks

House of the Queyras Regional Nature Park



3580 Route de l'Izoard, 05350 Arvieux

pnrq@pnr-queyras.fr Tel : +33 (0)4 92 46 88 20 http://www.pnr-queyras.fr/

OTI du Guillestrois et du Queyras Maison du Tourisme du Queyras, 05350 Château-Ville-Vieille

info@guillestroisqueyras.com Tel : +33 (0)4 92 46 76 18 http://www.guillestroisqueyras.com



## 🔼 La Monta hamlet (A)

The name of this hamlet stems from the fact that it is the starting point of the climb to the Col de la Croix. Formerly populated and active, the hamlet suffered multiple damages throughout history. Various avalanches that devastated the place, the one in 1885 being the most damaging, destroying 12 houses. In 1944, it was German troops that set the town on fire. The flood of 1957 left only two buildings that still exist today: the cottage and the Saint Laurent chapel.

Attribution : Benjamin Musella - PNR Queyras



## 🔁 Eurasian blue tit (B)

Hanging on top of a tree or a twig, the Eurasian blue tit eats small insects, larvae, caterpillars, spiders and invertebrates. Once the branch is cleaned, the Eurasian blue tit moves on to the next one. Occasionally, it can eat fruits and seeds. The female nests in holes of trees or walls. It broods 7 to 13 eggs for 15 days while the male feeds. The chicks will be entirely dependent on their parents their first month of life.

Attribution : Benjamin Musella - PNR Queyras



## The Upper Guil (C)

View on the upper valley of the Guil from the slope. Attribution : Benjamin Musella - PNR Queyras



#### Napoleon refuge (D)

In his will, Napoleon I left half of his estate in Alsace, Bourgogne, Ile de France, Champagne, Forez and Dauphiné, in restitution for the invasions suffered. 34 years later, Napoleon III has a committee interpret the will of his uncle which distributes the funds. 26 departments including the Hautes-Alpes are granted the sum of 50,000 francs. This sum was initially intended to help the deaf and blind of the department but few requests were made. The money is eventually used to build six shelters on the main passes of the department. Attribution : Benjamin Musella - PNR Queyras



## Lacroix (E)

In the Middle Ages, the upper Guil passes allowed numerous exchanges between the Queyras and Italy. The inhabitants of Queyras practised transhumance in the fall to Italy and took the opportunity to sell cheese and meat. In the 13th century, a French-Italian market existed in Abriès. Many Italian merchants came to trade there. In the 16th century, persecuted throughout the Italian Piedmont valleys, hundreds of Waldensians (Followers of the christian movement founded by Peter Waldo) travel these mountain passes to find refuge in the Queyras before having to migrate again a century later. They played an important role in the establishment of Protestantism in the Queyras.

Attribution : Benjamin Musella - PNR Queyras



## The Larch (F)

Originally from the Alps and the Carpathians, the larch is the only conifer to lose its needles in winter and to bear this red colour in the fall. By falling, the needles enrich the soil and encourage the arrival of new species. With its powerful roots and flexibility of its branches and trunk, it settles in the deforested areas without fearing avalanches. The Praroussin forest embraces many individuals over 500 years old.

Attribution : Benjamin Musella - PNR Queyras

# www.cheminsdesparcs.fr

Tours et détours dans les Parcs naturels régionaux de Provence-Alpes-Côte d'Azur



- En aucun cas les auteurs des contenus de ce site ne sauraient être tenus pour responsables de problèmes ou d'accidents sur les itinéraires cités.
- Cependant, nous comptons sur vous pour signaler toutes contradictions importantes entre cette fiche et le terrain.
- Pensez également à signaler les éventuels problèmes rencontrés pendant votre balade sur http:// sentinelles.sportsdenature.fr (erreur de balisage, panneau défectueux, pollution, conflit d'usages...).
- La vente de cette fiche est autorisée au coût d'impression.
- Ne pas jeter dans la nature.

L'outil Geotrek a été financé par l'Union européenne, le Parc national des Ecrins et le Parc national du Mercantour.

Le projet Chemins des Parcs est financé par la Région Provence-Alpes-Côte-d'Azur et les Parcs naturels régionaux des Alpilles, de Camargue, du Luberon, du Queyras et du Verdon.

Ce projet partenarial rassemble également le Comité Régional du Tourisme, les agences départementales de développement touristique, les offices de tourisme et les syndicats d'initiative.

- The authors of this website will in no case be held responsible for problems or accidents on the routes mentioned.
- We count on you to point out any inconsistency between this content and the field itineraries
- Please report any problems encountered on the routes (route marking problems, defective panels, pollution, conflict of uses ...) on http://sentinelles.sportsdenature.fr
- The sale of this sheet is authorized at the cost of printing
- Please don't litter

The Geotrek tool was funded by the European Union, the Ecrins National Park and the Mercantour National Park.

The Chemins des Parcs project is funded by the Provence-Alpes-Côte-d'Azur Region and the regional nature parks of Alpilles, Camargue, Luberon, Queyras and the Verdon.

This project was developed in partnership with the Regional Tourism Committee, the departmental tourist development agencies, and tourist offices.

# www.cheminsdesparcs.fr

*Tours et détours dans les Parcs naturels régionaux de Provence-Alpes-Côte d'Azur* 

Avec le soutien de



